

GUIDELINES

Thank you for adhering to the following preserve use guidelines:

- Dogs must stay under voice command or leash, and be leashed when approaching other hikers.
- · Pack out all trash including dog waste.
- No overnight camping or fires.
- Do not trespass on neighboring private property.

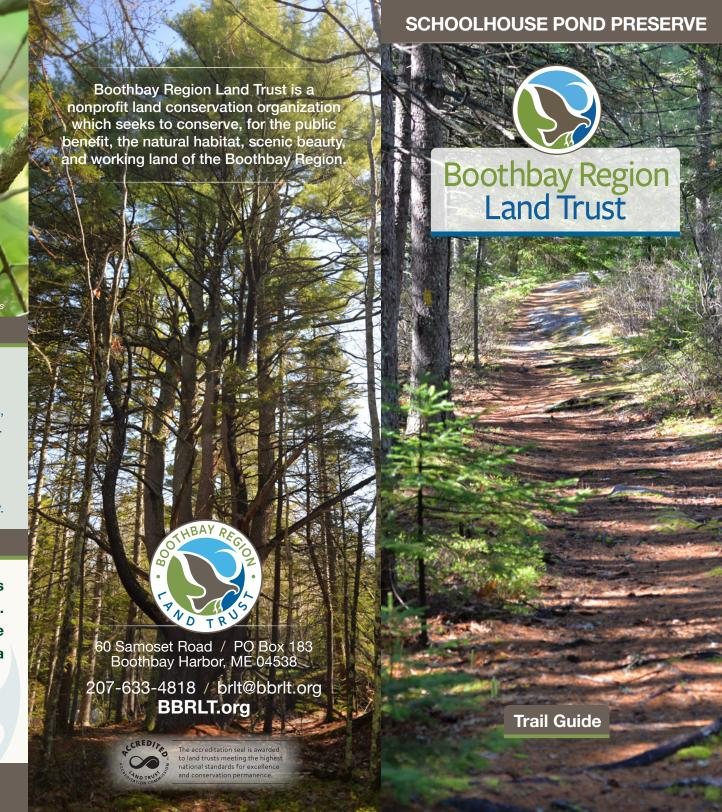
MEMBERSHIP

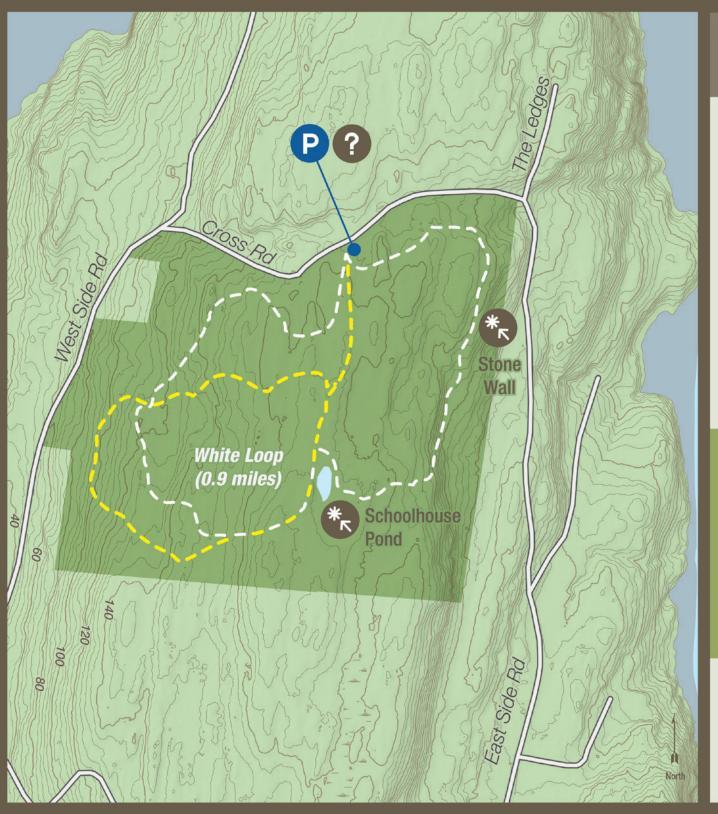
Our land conservation and public access rely on the financial support of our members. If you enjoy our nature preserves, please consider becoming a member by making a donation today.



To join us, scan this QR code or visit us at

BBRLT.org

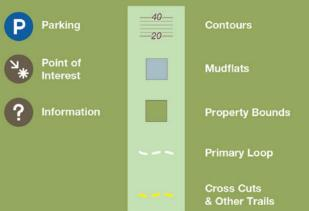


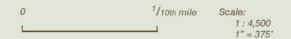


SCHOOLHOUSE POND PRESERVE

Schoolhouse Pond Preserve is a quiet, wooded preserve featuring an easy 1.2-mile loop trail through mixed forest land with wildflowers, interesting rock formations and a beautiful old stone boundary wall.

The property was the site of a former schoolhouse from about 1840-1895. A small cranberry bog known locally as Schoolhouse Pond can be found by following the wider, multi-use trail through the center of the property.





Maine Orthoimagery Library, 2018 imagery; the National Elevation Dataset; the National Hydrography Dataset; the Maine GIS Data Library (NG 911 Roads, Parcel Data, Conserved Lands Database); Boothbay Region Land Trust (trail data, points of interest); all data projected in UTM 19 North, NAD 83.

Made by Rhumb Line Maps, 2022.